



WESTGATE CENTRE

MAPLE RIDGE, BC




Westgate Centre is the dominant grocery anchored open centre in western Maple Ridge and also services nearby Pitt Meadows. Accessible by Maple Ridge's two major east/ west thoroughfares, Westgate Centre is the destination for convenience based retail and service uses in western Maple Ridge. Westgate Centre's location on Lougheed Highway just east of the northern off ramp of the Golden Ears Bridge linking Maple Ridge to the Fraser Valley communities south of the Fraser River ensures a superior traffic flow to and past the Shopping Centre.











PROPERTY HIGHLIGHTS

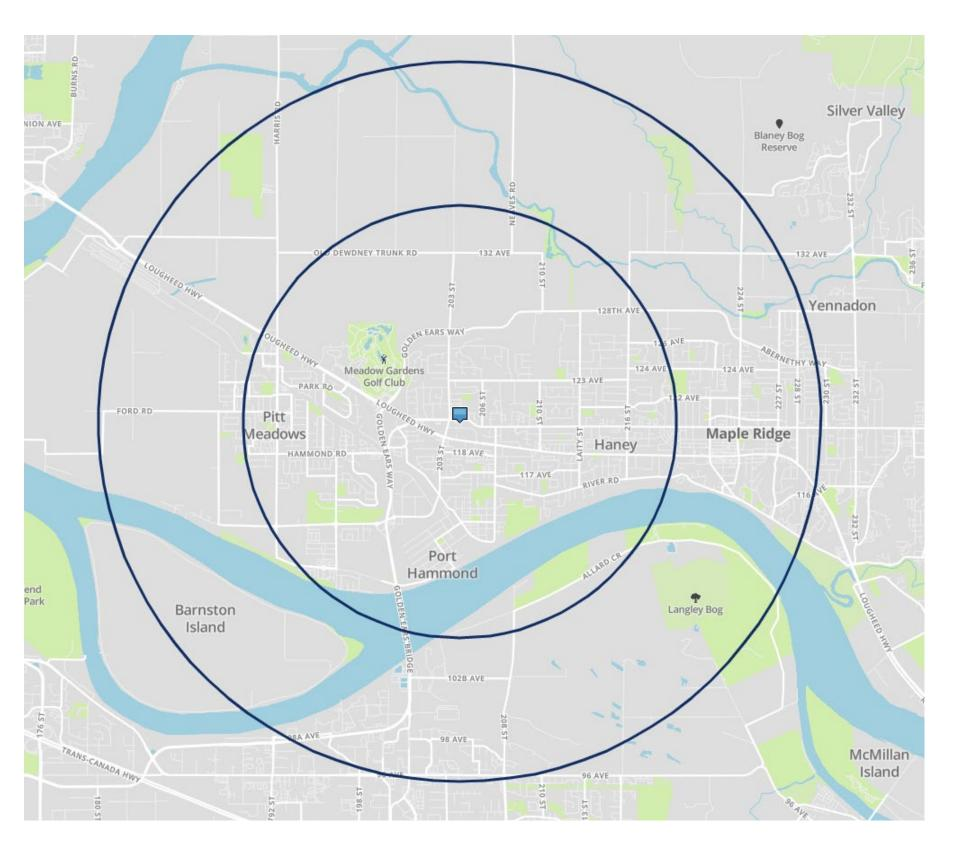
ADDRESS	20398 Dewdney Trunk Road Maple Ridge, V2X 2E3	
MAJOR INTERSECTION	Lougheed Highway and 203rd Street	
GLA (SQ. FT)	170,135	
NUMBER OF STORES AND SERVICES	43	





DEMOGRAPHICS





TRADE AREA (2024 ESTIMATES)

	DISTANCE	3 KM	5 KM
20	FAMILIES WITH CHILDREN	46%	42%
\frac{1}{2} \frac\	TRADE AREA POPULATION	43,022	71,115
\$	AVERAGE HOUSEHOLD INCOME	\$138,659	\$123,366

SITE PLAN AND TENANT DIRECTORY

200

Professional Offices

located above

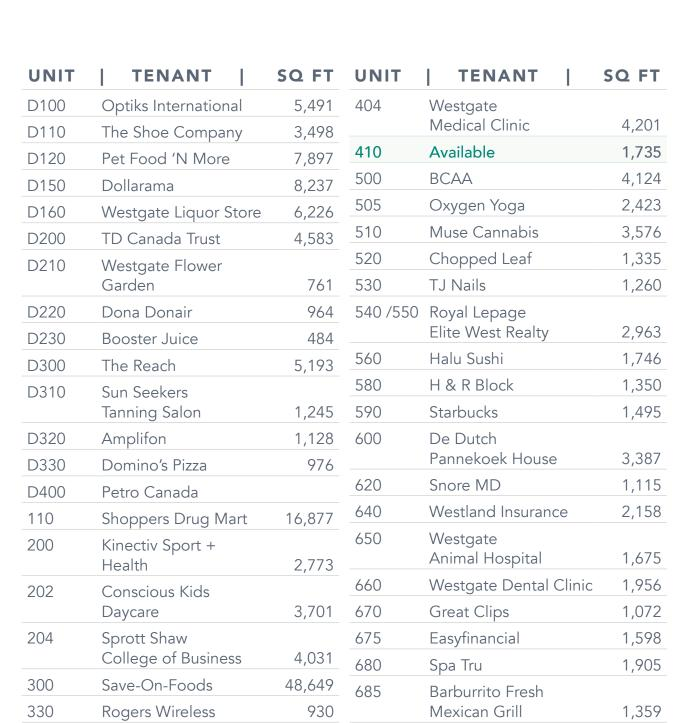
Shoppers Drug Mart

Upper Leve Courtyard 202

204



ALLILI



690

2,100

Fatburger



1,958

Ban Chok Dee

Thai Cuisine

